

ref-u-gee

A person with a well-founded fear of government persecution for reasons of race, religion, nationality, political opinion or membership in a particular social group.

As defined by the United Nations

What doesn't that include?



Natural Disaster

Extreme drought, earthquakes, floods, and other devastating effects of climate change



Failing Infrastructure

Lack of communication structures, crumbling roadways, and poor public services like healthcare and education



Lack of Resources

Lack of access to clean water, extreme hunger, severe economic disparity, and widespread poverty

What does that mean?

Millions of people are left in crisis.

Governments are not legally bound to grant asylum to individuals fleeing their home countries for humanitarian reasons despite the imminent threat to their safety.

Each nation is free to establish their own regulations regarding the acceptance of refugees under humanitarian conditions, meaning many sufferers are turned away.

Project Solution

Create an interactive light installation displaying asylum-seeker and failure state data. Allow the user to manipulate the display through an iPad application and to explore detailed information further explaining a country's health within specific factors.



UN Refugee Agency

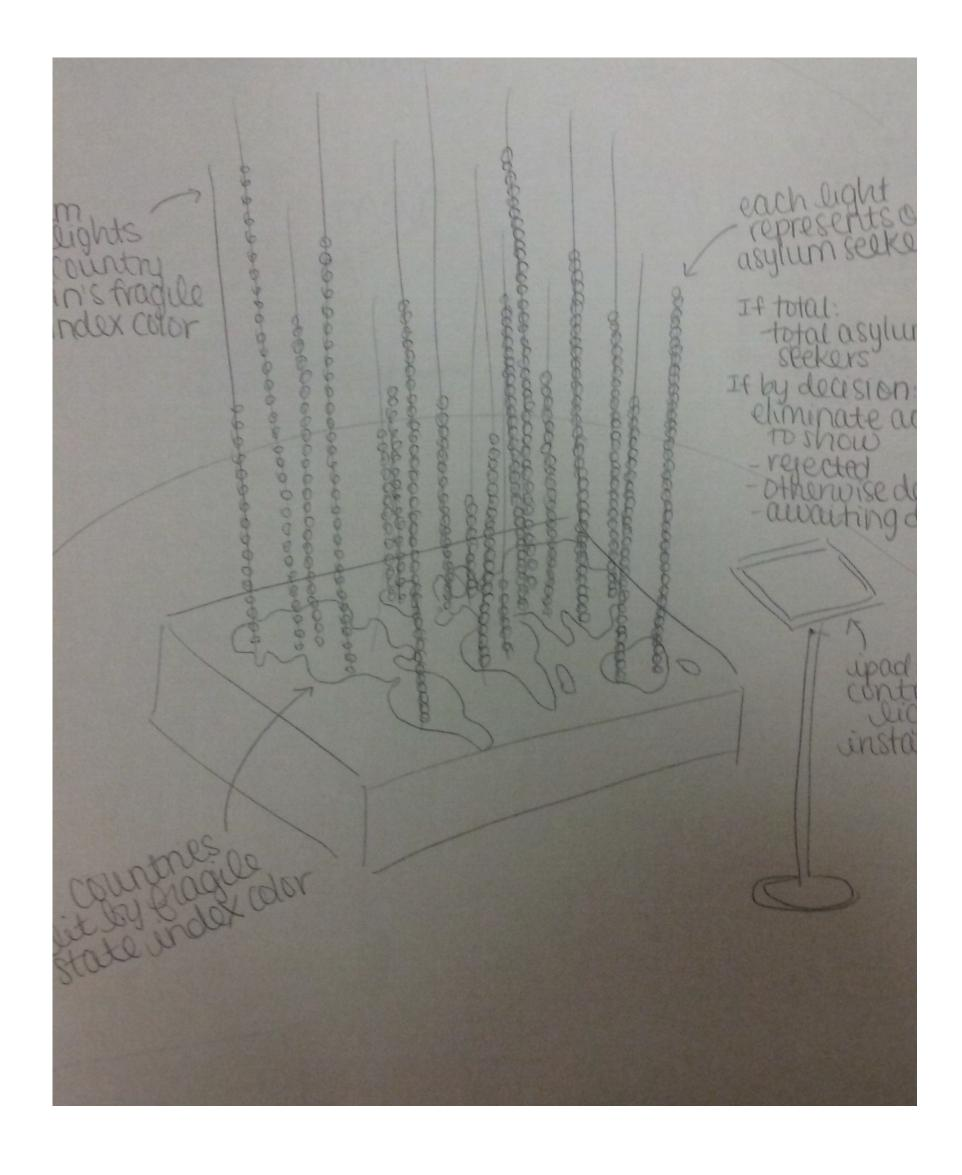
Maintains a detailed, extensive global database of population statistics of refugees, asylum-seekers, internally displaced persons, returned refugees, returned IDPs, stateless persons, and other persons of concerns recieving assistance from the UN.

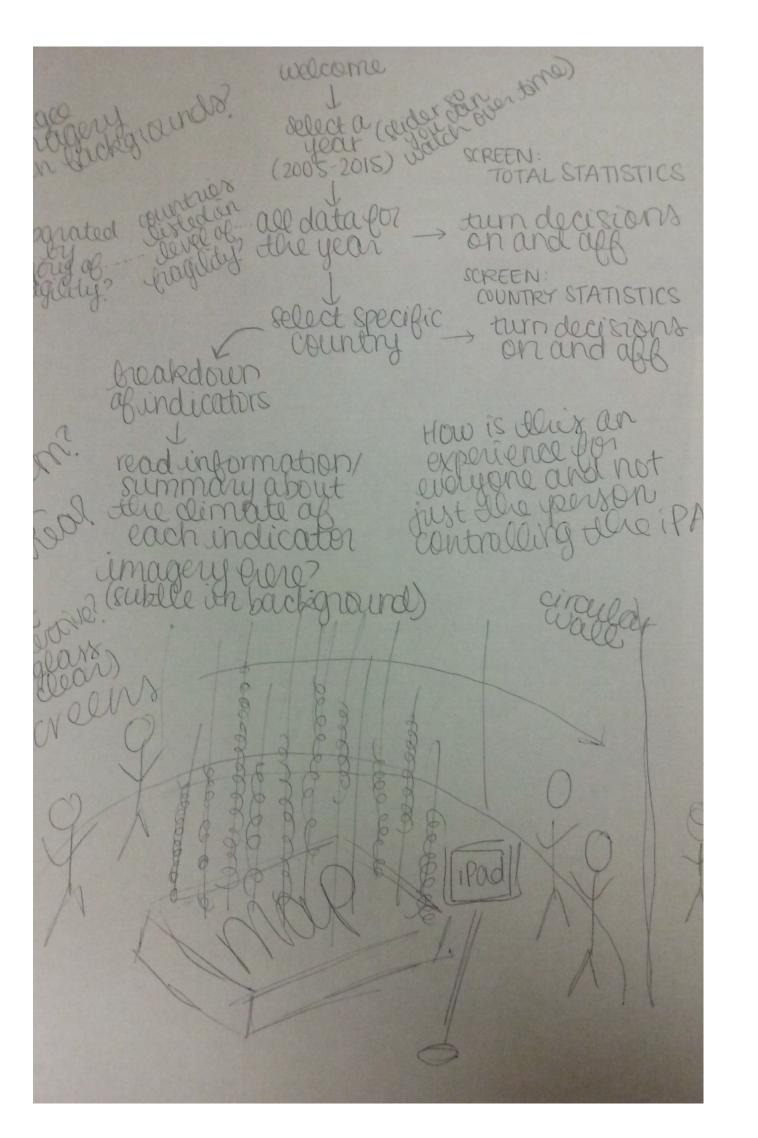


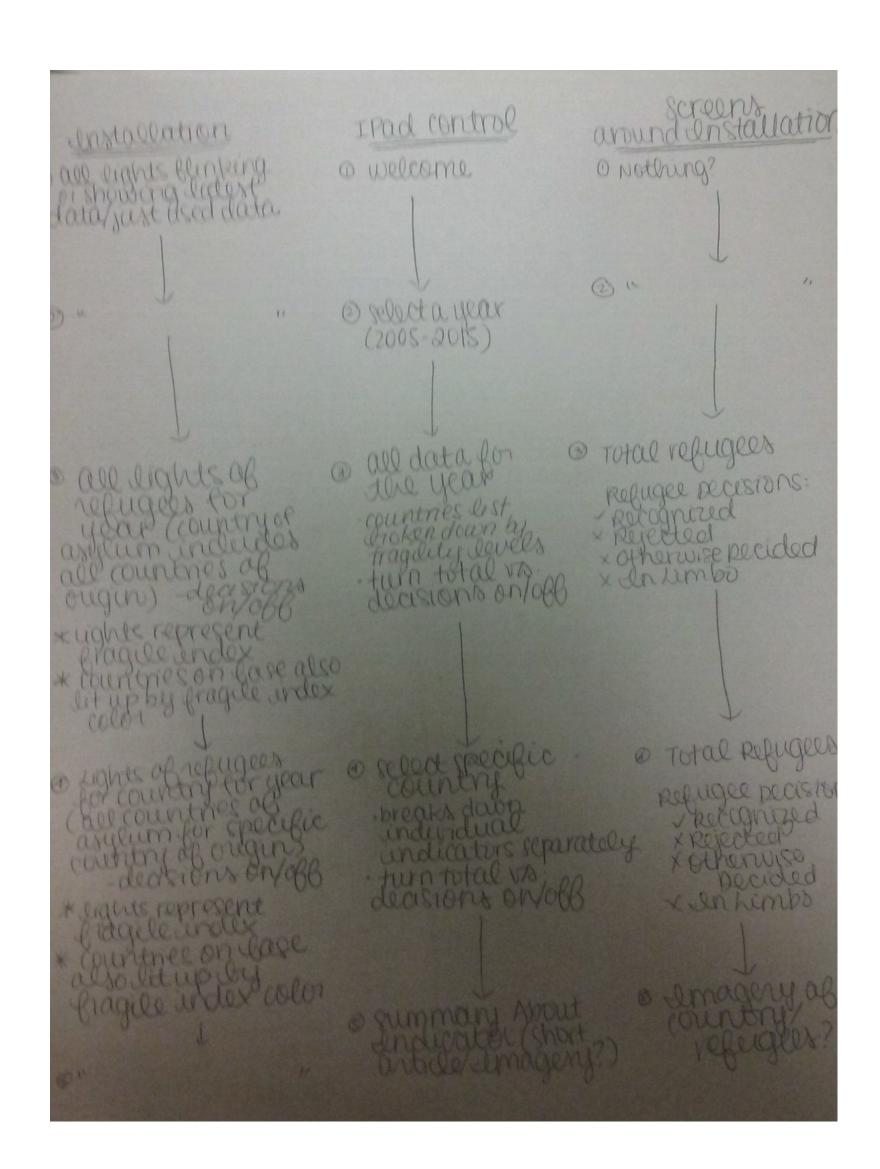
VS

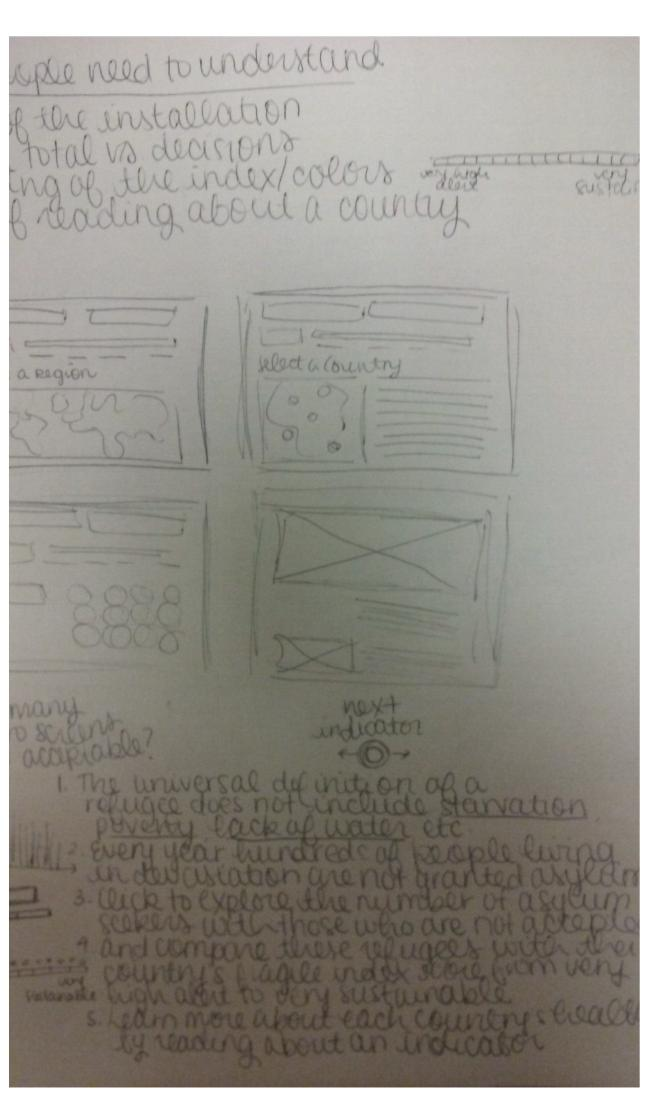
Fund for Peace

Annually compiles a Failed Index Score (FSI) for each country representing the overall health of the nation. Scores range from very high alert to very sustainable and are based on a dozen economic, social, political, or military indicators.









1 Timeline

Manipulate installation and map to explore data by year.

2 Data controls

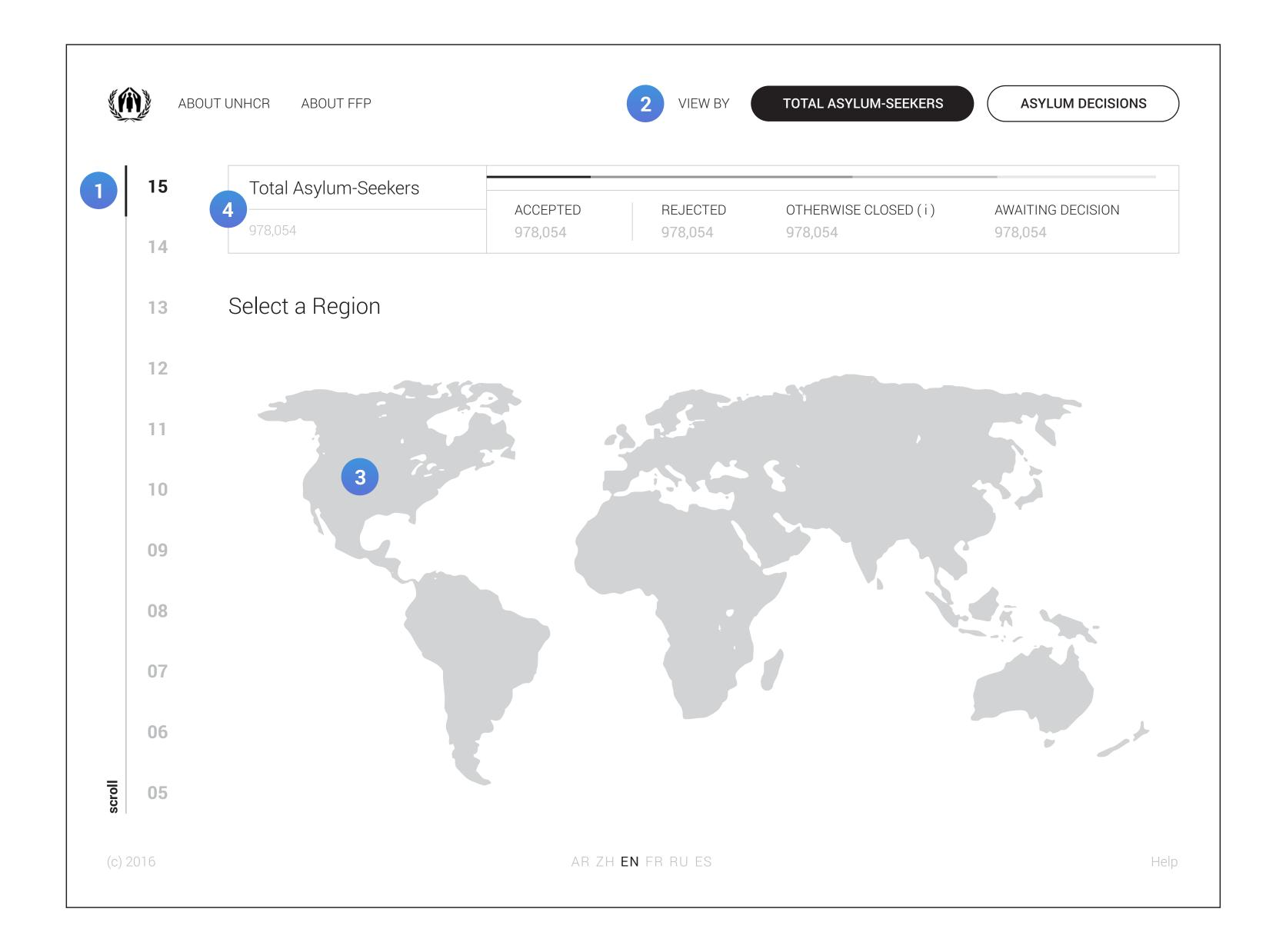
Toggle to view the total population of asylum seekers or only those who were not recognized.

3 Map

Tap to select region of focus to then select a specific country.

4 Data graph

Details the data represented in the installation.

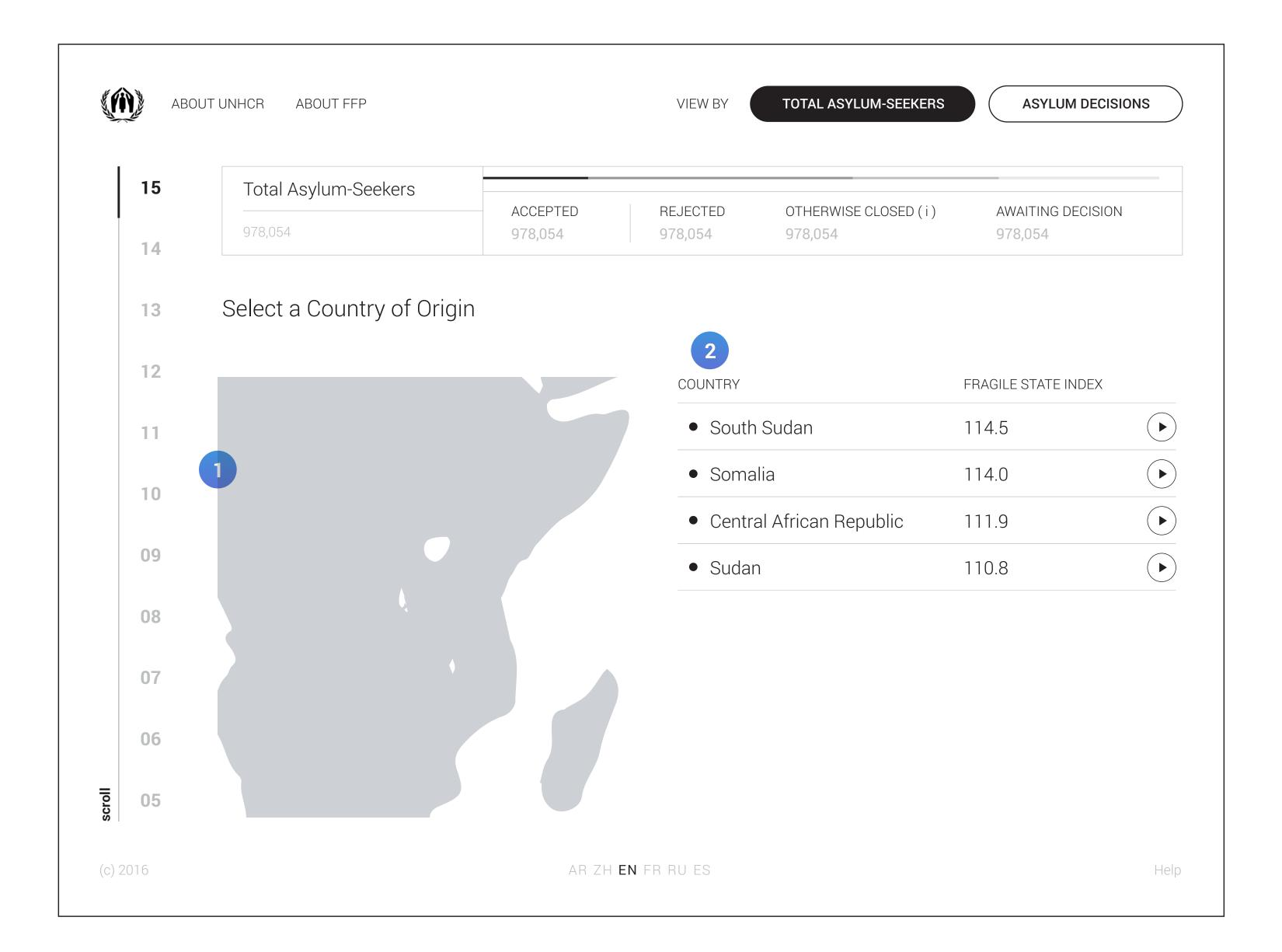


1 Detail map

Swipe map in any direction to switch to a different region.

Country list

Tap to explore detalied information about a specific country.



1 Fragile State Indicator

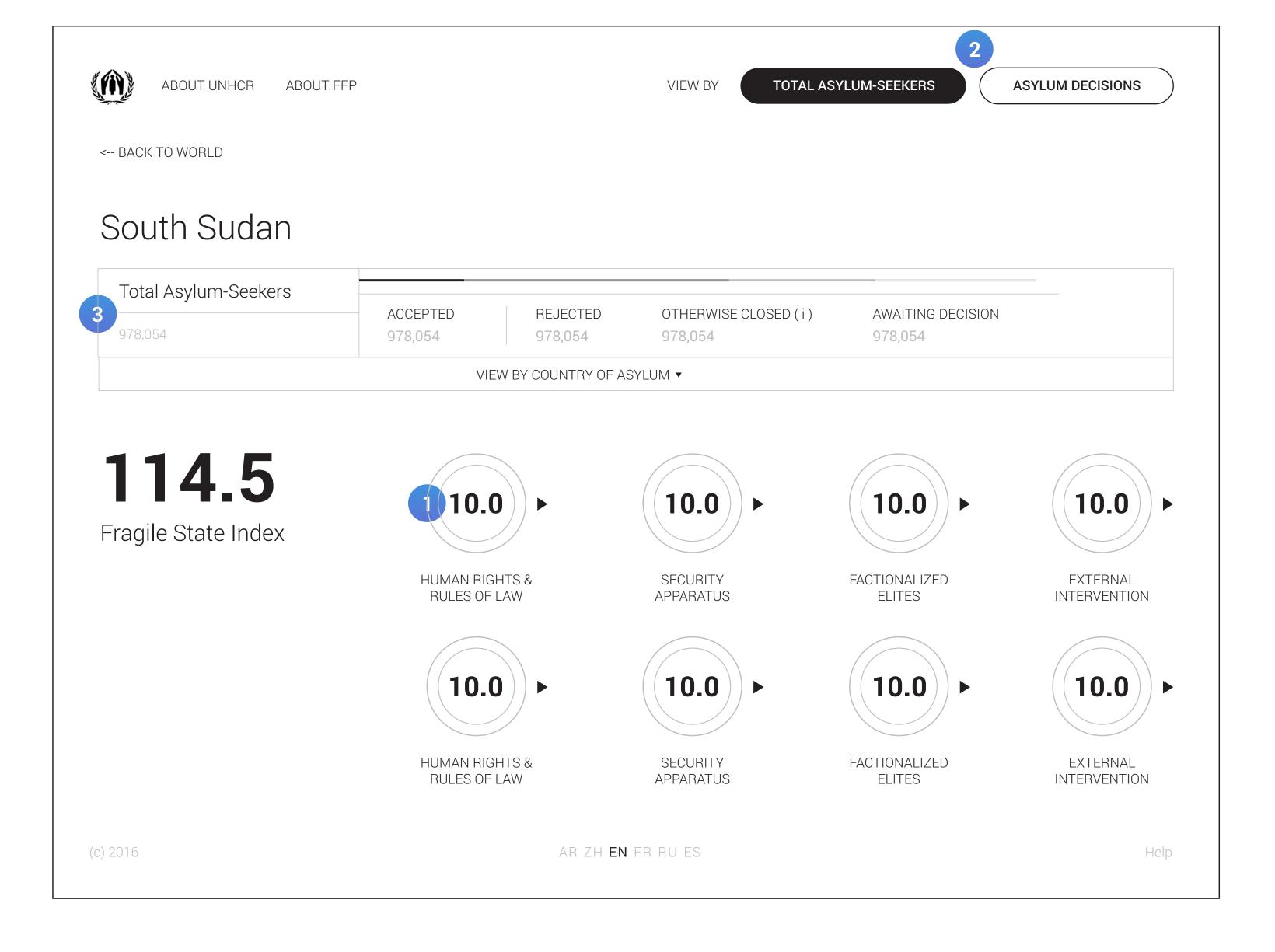
Tap to explore more information about a specific factor.

2 Data controls

Toggle to view the total population of asylum seekers or only those who were not recognized.

3 Data graph

Details the data represented in the installation.

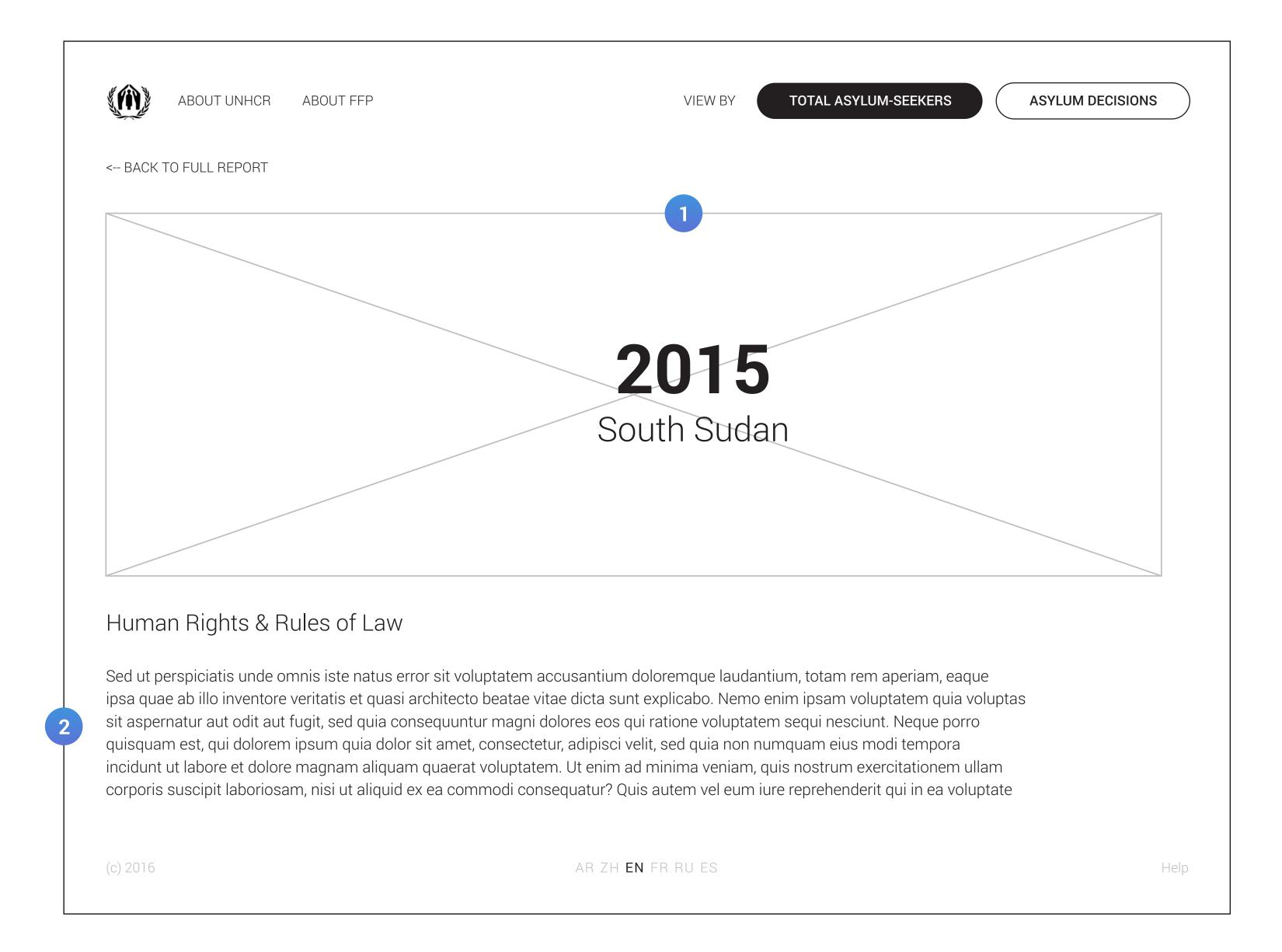


1 Full-Width Images

High-quality imagery demonstrating the article content.

2 Indicator Overview

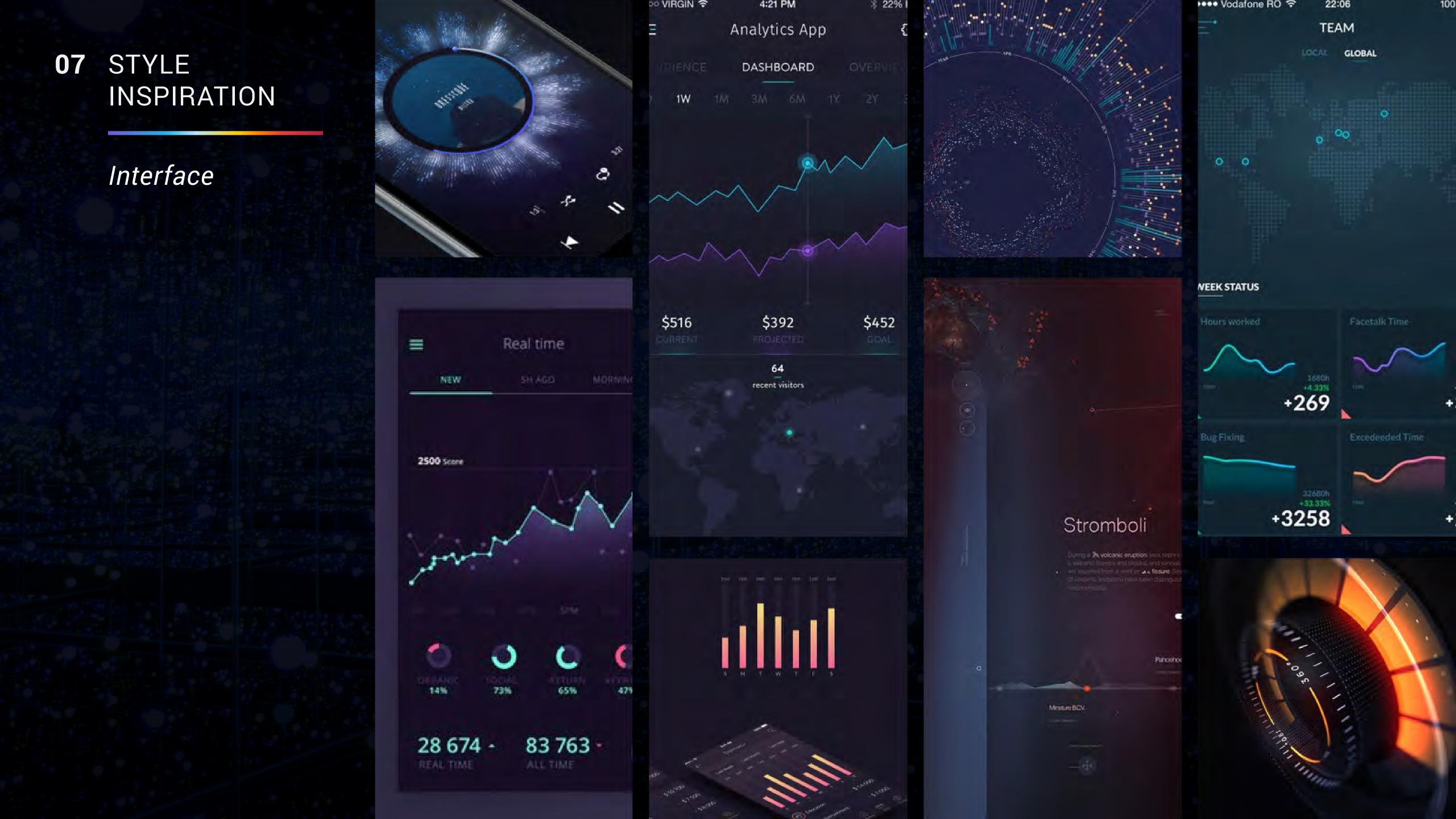
Brief summary of the climate regarding the specific factor, including text call-outs of key summary takeaways.



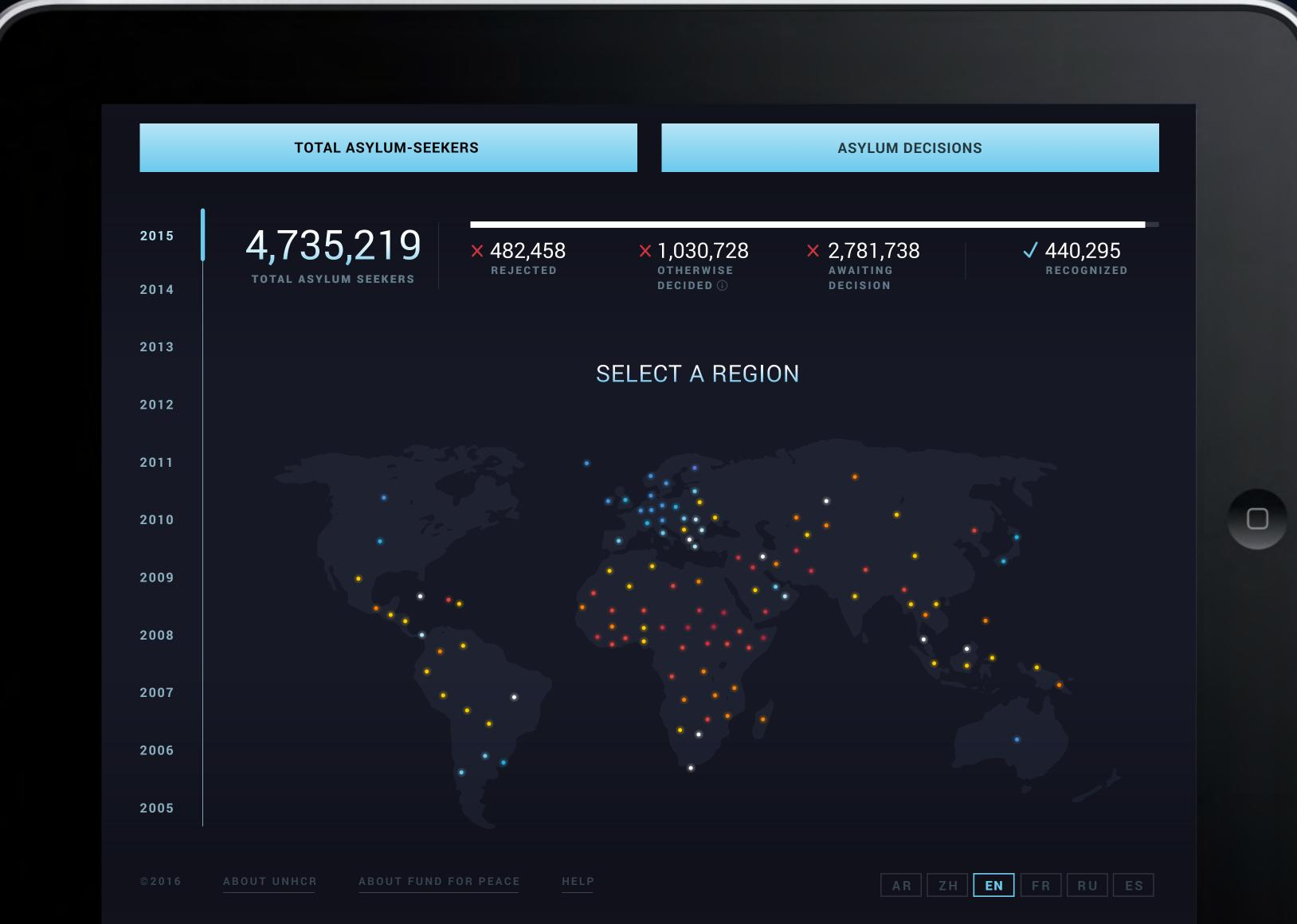
07 STYLE INSPIRATION

Installation

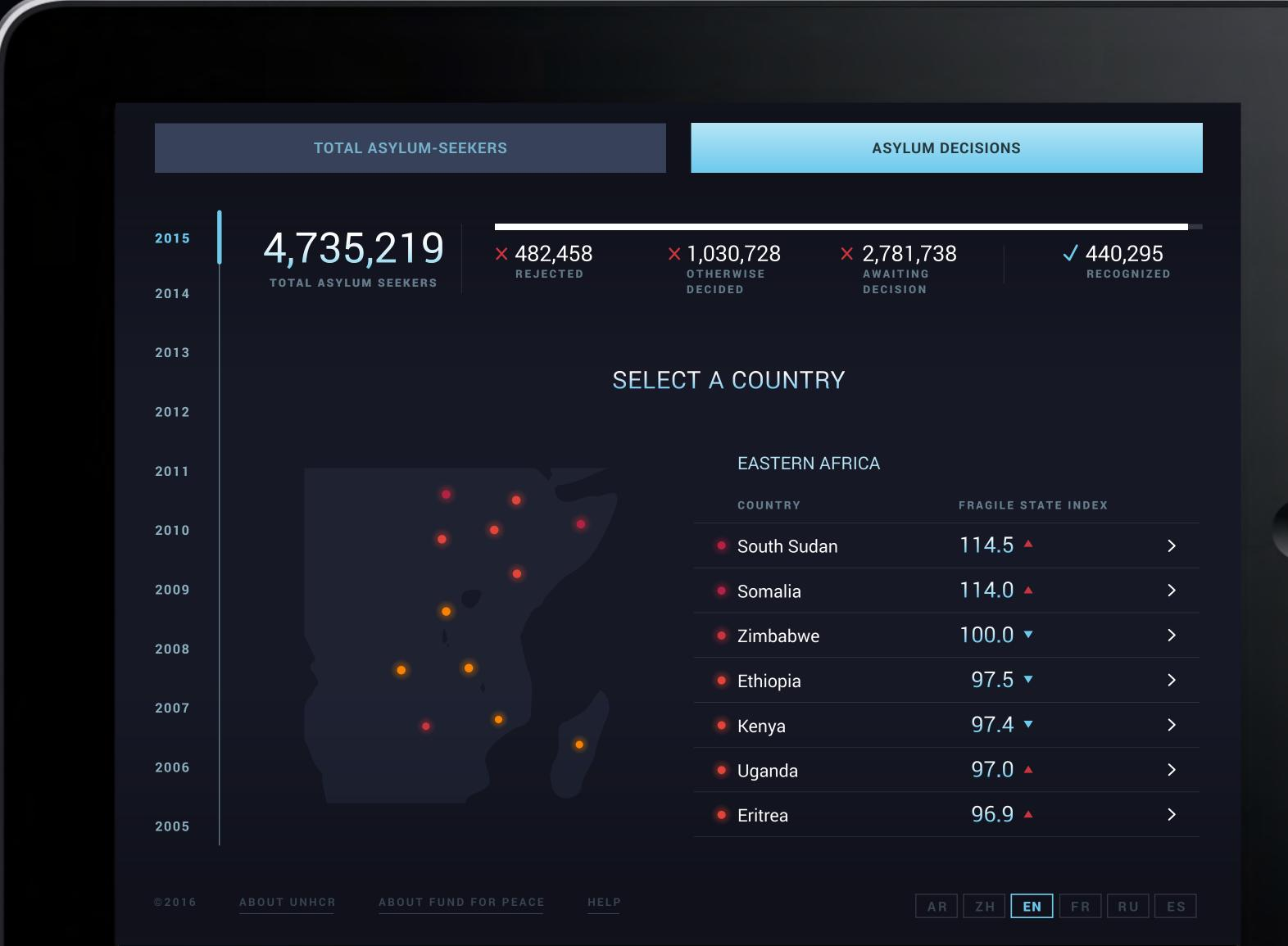




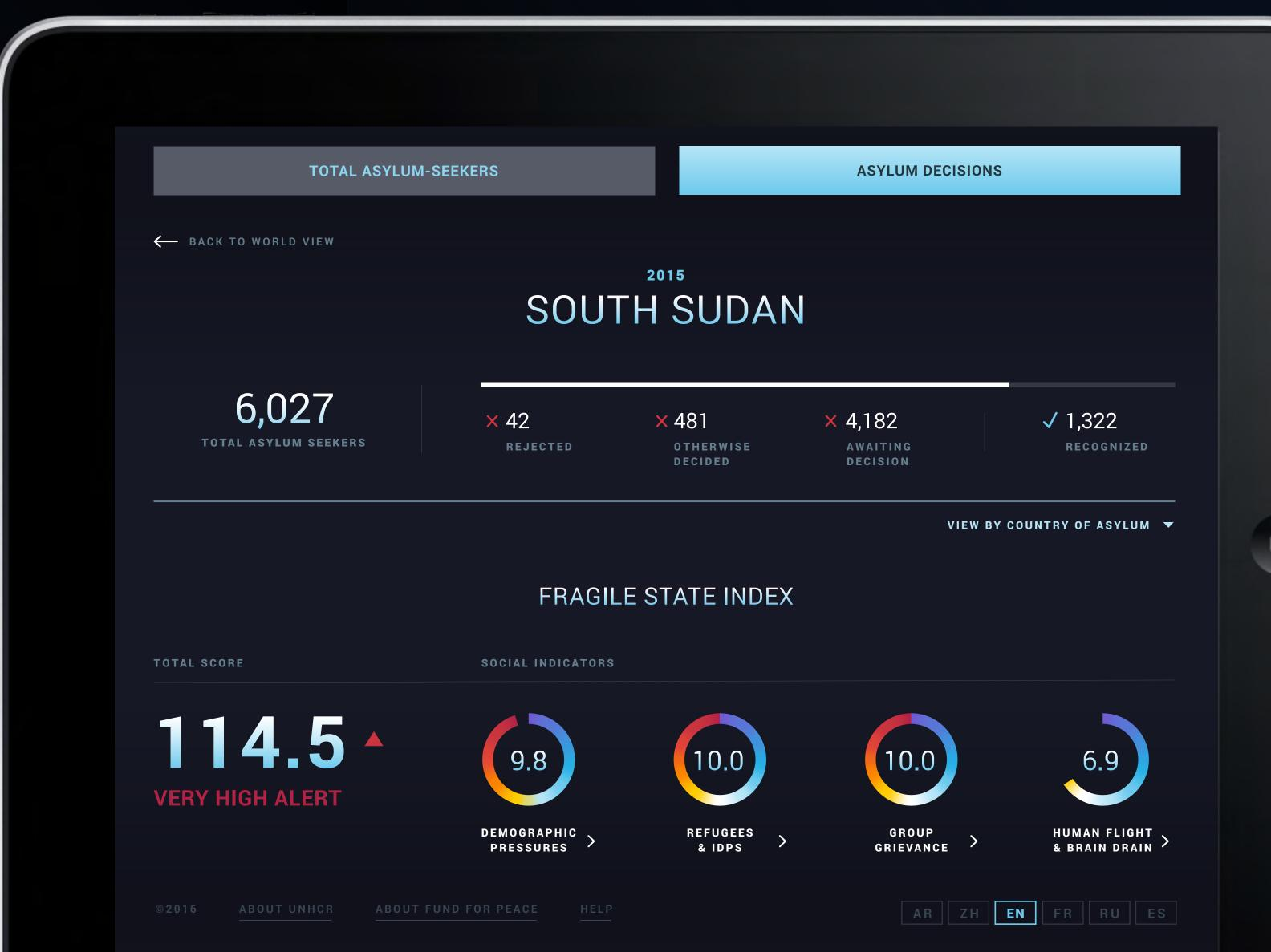














← BACK TO SOUTH SUDAN

PUBLIC SERVICES



INDICATOR SCORE



Significant progress has been made in addressing the large numbers of children out of school and youth who have missed out on formal education opportunities because of decades of conflict and underdevelopment.

"Fewer than half of those entering primary school complete a full cycle, with most

